# Temporalities and the Urban Fabric

Co-Producing Liminal Spaces in Transitional **Epochs** 

> urban temporalities liminal spaces augmented reality in urban design spatial justice transitional urban epochs

## Mehan, Asma¹; Mostafavi, Sina²

<sup>1</sup>Texas Tech University, Huckabee College of Architecture, Architectural Humanities and Urbanism (AHU) Lab, TX, USA. https://orcid.org/0000-0002-7381-6663 asma.mehan@ttu.edu

<sup>2</sup>Texas Tech University, Huckabee College of Architecture, Hybrid Intelligence Design & Architectural Robotics Systems (Hi-DARS) Lab, TX, USA https://orcid.org/0000-0002-7558-7569 sina.mostafavi@ttu.edu

Citation: Mehan, A., Mostafavi, S. (2023). "Temporalities and the Urban Fabric" UOU scientific journal #06, 116-125.



This research critically examines the complex interplay between temporality and urban spaces amidst transitionary phases, with a specific focus on the metropolitan areas of Houston and Amsterdam. Recognising these cities as exemplars of urban temporal flux, the study delves into the transient nature of liminal spaces and their impact on urban dynamics and socio-political landscapes. Methodologically, this research innovates by intertwining Augmented Reality (AR) and Gamification with conventional urban studies methodologies, presenting a cutting-edge approach to examining urban temporalities. This interdisciplinary method, which integrates Design Computation, Fabrication, Urban Communities, and Spatial Justice perspectives, allows for a nuanced exploration of the transient and often elusive nature of urban spaces. Moreover, the study critically evaluates the role of Extended Reality (XR) in enhancing both theoretical and practical approaches in urban studies. By leveraging XR, the research not only provides a novel perspective on the subject matter but also redefines methodological frameworks, enabling a deeper understanding of the complexities inherent in urban transformations during transitional periods.

#### INTRODUCTION

The research entitled 'Temporalities and the Urban Fabric: Co-Producing Liminal Spaces in Transitional Epochs' embarks on a critical exploration of urban temporalities in two distinct yet interrelated urban contexts: Houston and Amsterdam. The selection of these cities was driven by their illustrative roles in showcasing the multifaceted nature of urban transition and the concept of liminality within diverse socioeconomic and cultural frameworks.

Houston, a city emblematic of North America's urban narrative, offers a unique lens to scrutinize the complex interplay between rapid industrial growth, socio-economic diversity, and environmental challenges (Mehan & Casey, 2023). Galena Park, a microcosm within Houston, exemplifies the transformative impacts of industrial expansion. Here historical industrialization has shaped its urban landscape and community dynamics, thereby serving as a potent example of the interplay between economic development, environmental policies, and urban fabric (Mehan & Mostafavi, 2023; Checker, 2005; Boom, 2017). The study of Houston and Galena Park, therefore, provides critical insights into how industrial growth and environmental policies collectively influence the evolution of urban spaces, particularly in terms of socio-environmental justice and spatial transformation (Mehan & Stuckemeyer, 2023; Mehan et al., 2022).

Amsterdam, in contrast, presents a narrative deeply rooted in European urban history, characterized by historical layers and socio-cultural diversity (Novak et al., 2023). The Bijlmermeer area, with its intricate history of immigration and urban redevelopment, offers insights into the challenges of urban planning, socio-cultural integration, and the resilience of urban communities in the face of changing socioeconomic landscapes (Nell & Rath, 2009; Heilbron, 2023). Markenplein, embodying the confluence of historical and modern urban dynamics, allows for an exploration of how historic legacies and

contemporary urban policies intersect to shape the city's identity and spatial dynamics.

These areas in Houston and Amsterdam were meticulously selected to illuminate the dynamic interplay between time, space, and society in urban environments. The juxtaposition of these cities, each with their unique temporal narratives and liminal spaces, offers a rich context to explore the evolution of urban spaces against the backdrop of historical significance, current realities, and potential futures (Mehan & Mostafavi, 2022). This comparative approach allows for a deeper understanding of how urban temporalities and liminal spaces influence and are influenced by socio-political and environmental dynamics across different geographic and cultural settings (Williams et al., 2020; Schäfer & van Es, 2017).

In sum, this research seeks to unravel the complexities inherent in urban transformations, highlighting the significance of time and transition in shaping the urban fabric. The exploration of Houston and Amsterdam, with their respective areas of focus, serves as a foundational narrative for understanding the role of liminal spaces in the ongoing evolution of urban landscapes.

#### **METHODOLOGY**

The methodology of this study is centred around the integration of digital technologies, specifically Augmented Reality (AR) and Extended Reality (XR), to explore and represent the temporal dynamics of urban

Augmented Reality (AR): AR technology was employed to overlay digital information onto physical urban models. This approach allowed for the visualization of temporal layers and socio-spatial data directly on the physical structures of the cities being studied. AR facilitated an interactive experience where users could engage with both the physical model and the augmented data, enhancing their understanding of the urban temporalities (Khasraghi & Mehan, 2023).

Extended Reality (XR): XR, encompassing a spectrum of immersive technologies including AR, Virtual Reality (VR), and Mixed Reality (MR), was used to create a comprehensive environment for users to experience urban spaces. This technology was instrumental in simulating different temporal scenarios within urban contexts, allowing users to experience potential future urban developments and changes (Mostafavi & Mehan,

Phygital Interaction: The term 'Phygital' combines 'physical' and 'digital,' referring to an approach that blends physical experiences with digital innovation. In the context of this study, phygital interaction refers to the engagement with physical models of urban spaces that are enhanced with digital data and simulations through AR and XR technologies. This approach enables a multi-sensory experience, allowing for a more profound understanding of the intricate layers of urban temporality.

Computational Design and Digital Fabrication: Computational design was utilized to create detailed and complex urban models, which were then brought to life using digital fabrication techniques. These models served as the base for phygital interactions, with digital technologies augmenting their functionality and enabling a deeper exploration of urban dynamics.

The methodology is grounded in an interdisciplinary approach, integrating concepts from urban studies, digital technology, and social sciences. By employing these methodologies, the study aims to provide new insights into the temporal dynamics of urban landscapes, offering a nuanced understanding of how cities evolve and respond to socio-political and environmental changes.

## **TEMPORAL** LIMINALITY IN **URBAN SPACES**

This section delves into the concept of liminality in urban environments,

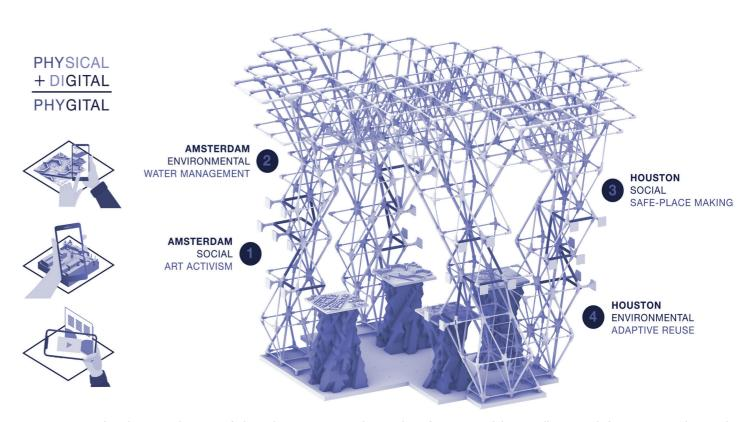


Fig. 1 - Left: Schematic diagram of phigital interactions, right: Final configuration of the installation with four integrated XR trails.

drawing from Victor Turner's seminal work that defines liminality as a transitional phase marked by the dissolution and reformation of social structures (Turner, 1969; Turner & Turner, 1978). Liminal spaces in urban contexts, as identified by Zimmerman (2008), exist as transformative zones straddling the public and private realms, prompting social and cultural interactions while challenging conventional notions of belonging (Auge, 1995; Horvath, Thomassen & Wydra, 2015). These spaces, particularly in cities like Houston and Amsterdam, often reflect and are influenced by prevailing power dynamics, impacting inclusivity and community representation (Shields, 1999; Ratto & Boler, 2014).

The research critically employs a suite of digital tools to analyse and interpret these urban liminal spaces. A key component of this methodology was the innovative use of 3D printing technology, combined with intricate lattice structure designs. This approach was instrumental in materialising the conceptual aspects of liminality into a physical installation. The lattice structures, a metaphor for the interconnected yet transient nature of liminal spaces, provided a tangible representation that facilitated a

deeper understanding of these complex urban phenomena (Bigger, 2009).

Further, the integration of digital interfaces with the physical installation created an interactive 'phygital' experience. This setup allowed for the dynamic presentation of urban data and narratives, thereby enriching the exploration of liminal spaces in Houston and Amsterdam. The digital aspect of the installation played a crucial role in visualising urban temporalities and spatial relationships, fostering a more immersive and informative experience for the audience (Mehan, 2023b) (Fig. 1).

Critically, this methodological approach highlights the potential of digital tools not just for visualization, but also for engaging with the socio-political dimensions of urban spaces. By intertwining physical models with digital data, the research underscores the evolving nature of urban liminality and its implications on community dynamics and urban planning. This intersection of digital technology and urban studies provides a novel lens through which the complexities of liminal spaces can be understood and discussed, emphasising their role as catalysts for socio-environmental evolution

and as platforms for inclusive urban development (Turner, 1967; Thomassen, 2009).

In conclusion, this section provides a comprehensive and critical overview of how digital tools were pragmatically applied in the research to examine and showcase the temporal and transformative characteristics of urban liminal spaces.

## **TEMPORAL LIMINALITY IN INTERDISCIPLINARY URBAN RESEARCH: TOWARDS A DYNAMIC SOCIO-ENVIROMENTAL IUSTICE**

Urban environments are perpetually evolving entities. This temporal progression, marked by phases of transformation and stasis, evokes Turner's concept of liminality—transitional states from what was to what might be. In this light, the temporal dimension of our interdisciplinary project reveals how urban spaces, and our understanding

Central to this project's approach is an acute awareness of the temporal flux inherent in urban contexts. The FabriCity XR project navigates the often-transient digital landscape, merging computation-based design with fabrication (Delgado et al., 2020). This oscillation between the digital and physical realms embodies a liminal space of its own. Much like the time-sensitive digital representations in architecture, these computational designs transition from ephemeral digital entities into tangible urban forms, epitomising the transitory nature of urban imaginaries (Kharvari & Kaiser, 2022).

Similarly, the exploration of socioenvironmental justice in Houston

and Amsterdam is not static but temporally contingent. Urban landscapes, reflecting historical, social, and political contexts, are always in flux. In this evolving temporal tapestry, notions of spatial justice are constantly renegotiated. These spaces do not just transition physically but also in the collective consciousness, influenced by the tides of time, politics, and sociocultural dynamics. Bishop (2012) provides a nuanced understanding of participation in these dynamic spaces, underscoring the importance of acknowledging the temporal shifts in communal engagement and perspectives.

Augmented Reality (AR) and Extended Reality (XR) are transformative technologies in urban studies, offering innovative

ways to visualize, interact with, and understand urban environments. AR enhances visualization by superimposing digital information onto physical spaces, providing dynamic and interactive platforms for viewing complex urban data and temporal layers. This capability significantly increases user engagement, allowing for a deeper public understanding of urban projects and planning processes. The integration of real-time data, such as traffic patterns or environmental conditions, through AR, further enriches the understanding of urban dynamics.

TEMPORALITIES AND THE URBAN FABRIC - A. MEHAN; S. MOSTAFAVI

XR, encompassing a range of immersive technologies including AR, takes this a step further by creating comprehensive environments for simulating various urban scenarios.

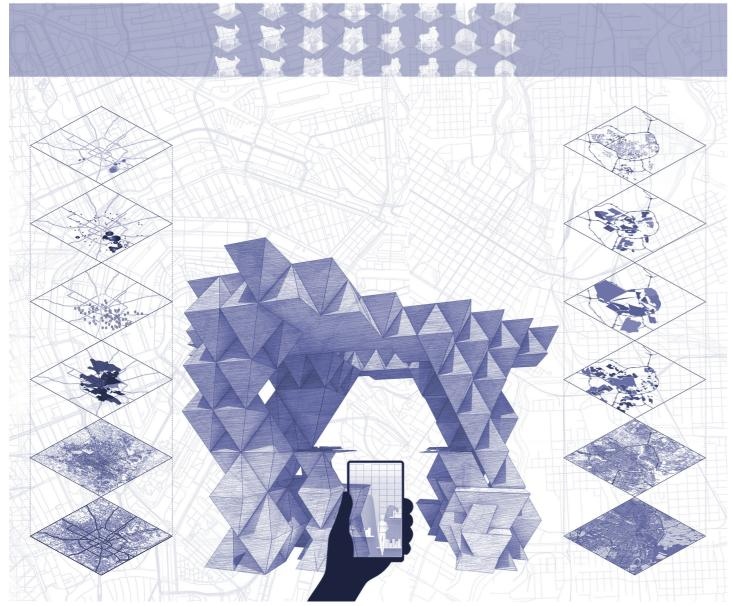


Fig. 2 - This schematic image illustrates the interdisciplinary Collaboration during the implementation of the FabriCity XR Project. Source: Authors.

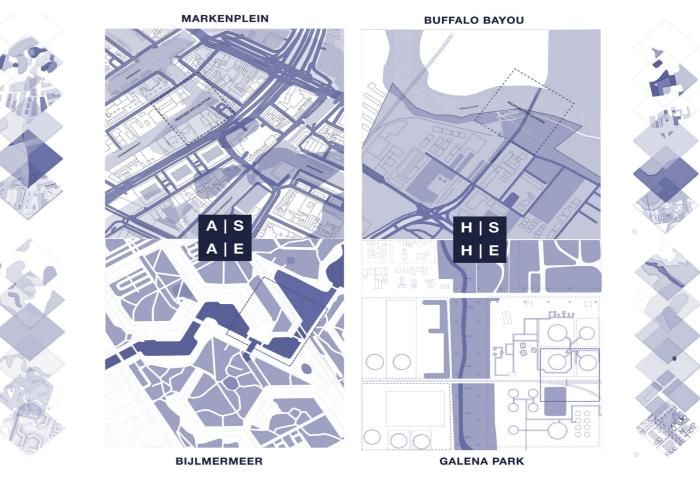


Fig. 3 - Macro maps of selected parcels in Houston and Amsterdam provide a 2D representation, while isometric exploted mapping illustrates the multi-layered analysis from social and environmental justice viewpoints in both cities. Source: Authors.

This immersion is invaluable for urban planning and decision-making, providing a multi-sensory experience that deepens the understanding of spatial and temporal aspects of cities. XR's capacity for collaborative planning, enabling stakeholders to interact within a shared virtual space, is particularly beneficial for inclusive and participatory urban design processes.

However, these technologies come with their own set of challenges. The reliance on AR and XR may limit accessibility for individuals without the necessary devices or technical knowledge. In the case of AR, the potential for data overload and the need for precise and accurate data are critical considerations. The effectiveness of AR visualizations is highly dependent on the quality and reliability of the underlying data and technology. On the other hand, XR's immersive experiences can be resource-intensive, requiring significant investment in both technology and expertise. User experience in XR can vary considerably due to individual

differences in technology usage and perception, which can influence the effectiveness of these tools in conveying complex urban concepts. Additionally, technical issues such as latency, resolution, and user interface design in XR can impact user engagement and the overall effectiveness of these technologies in urban studies.

In the context of this project, the integration of Extended Reality (XR) in Urban Design offers a unique temporal dimension. With XR, time is rendered malleable. Past, present, and potential futures converge, offering users an immersive journey through time. The "Phygital" concept, anchoring the FabriCity XR project, exemplifies this, collapsing timeframes as users navigate between the tangible and intangible (Fig. 2). FabriCity XR develop an interactive web-based platform DEVAR which allows the user to interact with the installation through any personal smart devices such as phones and tablets, without any need for external application. This temporal bridging fosters a more

profound understanding of socioenvironmental issues, as they are perceived not as static problems but as evolving challenges within an evershifting urban temporality.

In essence, recognising the inherent temporality in urban research allows for a more nuanced, critical examination of urban spaces. Only by acknowledging and embracing these temporal shifts can we hope to design and advocate for a just, inclusive, and dynamic urban future.

### **TEMPORALITIES IN URBAN SPACES: LESSONS FROM HOUSTON AND AMSTERDAM**

Understanding urban landscapes demands an engagement with temporality, for cities are more than mere spatial entities; they are temporal palimpsests bearing imprints of historical occurrences, present-day dynamics, and future aspirations (Mehan, 2023a). This




Fig. 4 - Contextual analysis and Historical analysis of Buffalo Bayou and Galena Park neighbourhoods in Houston from the social justice perspectives. Source: Authors.



Fig. 5 - Contextual analysis and Historical analysis of Bijlmermeer and Markenplein neighbourhoods in Amsterdam from the social justice and environmental justice perspectives. Source: Authors.

confluence of past, present, and anticipated futures serves as a backdrop against which the evolving narratives of cities like Houston and Amsterdam can be critically studied, especially in the context of sociopolitical shifts and environmental challenges.

In Amsterdam, the Bijlmermeer area, known for its immigrant history, particularly the Surinamese influx, has faced a complex set of socio-cultural and environmental challenges. These challenges include integrating a diverse population, managing socio-economic disparities, and addressing urban planning issues that arose from rapid and often unplanned development (Nell & Rath, 2009; Fraser & Howard, 2017). The tragic plane crash of 1992 in Bijlmermeer is not merely a historical footnote but a significant event that brought to light the area's underlying socio-environmental issues and galvanized efforts towards urban renewal and community resilience. In contrast, Houston's

Galena Park illustrates the impact of industrialization and its socioenvironmental footprint. This area, with its history of industrial development, has grappled with issues such as pollution, health hazards, and the displacement of communities due to industrial expansion and urban sprawl (Varış Husar et al., 2023; Checker, 2005; Boom, 2017). These challenges are emblematic of the broader issue of how industrial progress, without adequate socio-environmental considerations, can lead to adverse outcomes for local communities (Fig.3).

This project foregrounds socioenvironmental justice by adopting a multi-temporal perspective, as advocated by Schlosberg (2013). It emphasizes the importance of understanding the historical legacies of urban spaces and how they influence current and future socio-environmental dynamics. By employing Augmented Reality (AR), the project allows users to engage

with the juxtaposed temporal layers of these cities, fostering a deeper understanding of how past events and policies continue to shape present-day urban realities (Fig. 4 and

Furthermore, the research employs macro maps and isometric exploded mapping (Fig. 4) to provide a comprehensive analysis of social and environmental justice issues in both cities from multiple perspectives. This approach not only critiques traditional architectural and urban planning pedagogies but also champions a temporally aware understanding of urban spaces, aligning with the advocacy of Holifield, Chakraborty, and Walker (2018) for environmental justice. The contextual and historical analyses of neighbourhoods in Houston and Amsterdam (Fig. 5 and 6) are integral to this, highlighting the need for urban planners to consider multifaceted temporalities in their pursuit of equitable urban futures (Swyngedouw, 2004).

# **TEMPORALITIES AND THE DYNAMICS OF URBAN CHANGE: A CRITICAL REFLECTION ON THE FABRICITY XR PROJECT**

The FabriCity XR stands as a comprehensive exploration in urban studies, integrating digital technologies to investigate the evolving temporal dynamics of urban landscapes. This project aims to illustrate how urban spaces, shaped by their temporal, sociopolitical, and cultural contexts, are more than static physical entities; they are dynamic fabrics continuously evolving over time.

Central to the FabriCity XR Project is the innovative use of a lattice structure, which serves as a key element in representing the complexity of urban environments. This structure is not merely a physical form but a metaphor for the interconnected and multifaceted nature of cities, symbolising the mesh of pathways, interactions,

and systems that define urban life. The lattice, therefore, embodies the concept of temporality and liminality in urban spaces.

The project employs a phygital (physical + digital) approach, particularly through Augmented Reality (AR), to create an interactive experience with the lattice structure. This interaction is fundamental in illustrating the dynamic and layered nature of urban temporalities. Users can navigate through various temporal layers of the city – its past, present, and potential futures - facilitated by the AR technology. This phygital interplay enhances the understanding of the city as a living entity, characterized by continuous change and evolution (See Fig. 7).

Computational design and digital fabrication techniques are pivotal to this project. These advanced methodologies enable the precise and intricate realization of the lattice structure, which traditional fabrication methods would find challenging to replicate. The use of these techniques ensures accuracy in embodying the conceptual representations of urban complexities and allows

for adaptability to different urban contexts.

The lattice structure, enhanced by the phygital interaction, offers significant added value to the project. It provides a tangible and immersive platform to explore and understand urban temporalities. This structure transforms abstract urban concepts into a relatable and interactive format, facilitating a deeper engagement with the study of urban dynamics. Moreover, the combination of physical modelling with digital augmentation through AR brings a novel dimension to urban studies, encouraging users to engage critically with the concept of urban transformation.

In summary, the FabriCity\_XR project adopts a forward-thinking stance in urban studies, emphasising the significance of temporal factors in shaping urban landscapes. By integrating computational design, digital fabrication, and AR, the project presents a multifaceted exploration of urban temporalities, advocating for an understanding of cities as complex, evolving entities shaped by time and human interaction.




Fig. 6 - FabriCity XR Project, An overview of the assembled one-to-one installation in the exhibition venue, Venice Architecture Biennale 2023, ECC, Italy, Time Space Existence 2023, Palazzo Mora. Photo credits: Federico Vespignani.



Fig. 7 - FabriCity XR: Phygital interaction with urban models and Lattice structure.

\*The authors gratefully acknowledge the interdisciplinary collaboration between UCD (Urban Design and Community) and DCF (Design Computation and Fabrication) graduate architectural studios, as well as contributions from specialized courses in Urban Design and Community Development, and Smart Materials. The project's enrichment was furthered by engaging with industry stakeholders and external institutions, providing students with invaluable interactions with professionals. Tremendous support from Texas Tech University Huckabee College of Architecture, including students, research assistants, and staff, has significantly contributed to the project's success. The authors express gratitude to industry and external partners such as XTreeE, MyWebAR by DEVAR, Holcim, DIA Bauhaus, Fologram, and others, whose support made this project possible. Special thanks to the organizing team of the ECC Exhibition Venue in Venice for their professional support.

#### **BIBLIOGRAPHY**

AUGE, Marc. Non-Places: Introduction to the Anthropology of Supermodernity. London:

BIGGER, Stephen. "Victor Turner, Liminality, and Cultural Performance." Journal of Beliefs & Values 30, no. 2, 2009, pp. 209-212.

BIRD, Robert. "Andrei Tarkovsky and Contemporary Art: Medium and Mediation." Tate Papers, no. 10, 2008. ISSN 1753-9854. https://www.tate.org.uk/documents/370/tate\_ papers\_10\_robert\_bird\_andrei\_tarkovsky and contemporary\_art\_medium\_and\_me\_oJWxzDu.

BISHOP, Claire. Participation. Cambridge, MA: MIT Press, 2012.

BOOM, E. "Urban resilience in Houston and Amsterdam: A comparative analysis of flood management approaches." Journal of Environmental Planning and Management, 60(9), 1544-1561, 2017.

BULKELEY, H., & BETSILL, M. M. "Rethinking sustainable cities: Multilevel governance and the 'urban' politics of climate change.' Environmental Politics, 14(1), 42-63, 2005.

CHECKER, M. "Wiped out by the 'greenwave': Environmental gentrification and the paradoxical politics of urban sustainability." City & Society, 17(2), 255-299, 2005.

DeMERS, Jayson. "The 'Phygital' World: How Technology Will Bridge the Gap Between Physical and Digital." Forbes, 2017.

DELGADO, Juan Manuel Davila, Lukumon OYEDELE, Peter DEMIAN, and Thomas BEACH. "A Research Agenda for Augmented and

Virtual Reality in Architecture, Engineering and Construction." Advanced Engineering Informatics 45 (2020): 101122. https://doi. org/10.1016/j.aei.2020.101122.

FRASER, J. C., & HOWARD, C. "Environmental justice as process: Discursive strategies in contested urban landscapes." Geoforum, 86, 115-126, 2017.

HEILBRON, M. "Not for Surinamese: How Amsterdam closed entire neighborhoods to non-white Dutch people." e-flux online Journal, 22. Accessed [22 May 2023]. URL: https://www.e-flux.com/architecture/whereis-here/466510/not-for-surinamese-howamsterdam-closed-entire-neighborhoods-tonon-white-dutch-people/, 2023.

HOLIFIELD, R., CHAKRABORTY, J., & WALKER, G. (Eds.). The Routledge Handbook of Environmental Justice. London: Routledge,

HORVATH, Agnes, THOMASSEN, Bjørn, WYDRA, Harald (eds.), Breaking Boundaries: Varieties of Liminality. New York: Berghahn

KHASRAGHI, Safa Salkhi, and MEHAN. Asma. "Glocalization Challenges and the Contemporary Architecture: Systematic Review of Common Global Indicators in Aga Khan Award's Winners." Journal of Architecture and Urbanism 47, no. 2 (2023): 135-145. https://doi. org/10.3846/jau.2023.17176

KHARVARI, Farzam, and Lorenz Ewald KAISER. "Impact of Extended Reality on Architectural Education and the Design Process." Automation in Construction 141 (2022): 104393.

MEHAN, Asma, & CASEY, Zachary S. "Blue Infrastructures: An Exploration of Oceanic Networks and Urban-Industrial-Energy Interactions in the Gulf of Mexico." Sustainability 15, no. 18 (2023): 13699. https:// doi.org/10.3390/su151813699

MEHAN, Asma. "The Role of Digital Technologies in Building Resilient Communities." Bhumi, The Planning Research Journal (2023b): 33-40. DOI: 10.4038/bhumi.v10i1.92

MEHAN, Asma, & MOSTAFAVI, Sina. "Building Resilient Communities Over Time." In The Palgrave Encyclopedia of Urban and Regional Futures. Palgrave McMillan, 2022. doi:10.1007/978-3-030-51812-7 322-1

MEHAN, Asma, NAWRATEK, Krzysztof, and TAHAR, Farouq. "Beyond Community Inclusivity through Spatial Interventions." Writingplace 6 (2022): 136-147. https://doi.org/10.7480/ writingplace.6.6361

MILOVANOVIC, Julie, Guillaume MOREAU, Daniel SIRET, Francis MIGUET. "Virtual and Augmented Reality in Architectural Design and Education: An Immersive Multimodal Platform to Support Architectural Pedagogy." Presented at Future Trajectories of Computation in Design. 17th International Conference, CAAD Futures 2017. Istanbul, Turkey, July 2017.

MOSTAFAVI, Sina, and MEHAN, Asma. "De-Coding Visual Cliches and Verbal Biases: Hybrid Intelligence and Data Justice." In Diffusions in Architecture: Artificial Intelligence and Image Generators, pp. 150-159. Wiley, 2023.

NELL, L., & RATH, J. (Eds.). Ethnic Amsterdam:

Immigrants and Urban Change in the Twentieth Century. Amsterdam: Amsterdam University

NOVAK, Sonja, ÇIRAKLI, Mustafa Zeki, MEHAN, Asma, & QUINTEIRO, Sílvia. "The Narrative Identity of European Cities in Contemporary Literature." Journal of Narrative and Language Studies 11, no. 22 (2023): IV-VIII. https://doi. org/10.59045/nalans.2023.24

RATTO, Matt, BOLER, Megan (eds.). DIY Citizenship: Critical Making and social media. Cambridge, MA: MIT Press, 2014.

SCHÄFER, Mirko Tobias, Karin van ES (eds.). The Datafied Society: Studying Culture through Data, Amsterdam: Amsterdam University Press. 2017. ISBN [specific number if available].

SCHLOSBERG, D. "Theorizing environmental justice: The expanding sphere of a discourse." Environmental Politics, 22(1), 37-55, 2013.

SHIELDS, Rob. Lefebvre, Love, and Struggle: Spatial Dialectics. London: Routledge, 1999

SWYNGEDOUW, E. "Social power and the urbanization of water: Flows of power." In Oxford Research Encyclopaedia of Environmental Science, 2004.

THOMASSEN, Bjørn. "The Uses and Meanings of Liminality." International Political Anthropology 2, no. 1, 2009, pp. 5-27.

TURNER, Victor. "Liminality and Communitas." In The Ritual Process: Structure and Anti-Structure. Chicago: Aldine Publishing, 1969, pp.

TURNER, Victor. The Forest of Symbols: Aspects of Ndembu Ritual. Ithaca, NY: Cornell University Press, 1967.

TURNER, Victor., TURNER, Edith. Image and Pilgrimage in Christian Culture. New York: Columbia University Press, 1978.

VARIS HUSAR, Sila Ceren, MEHAN, Asma, ERKAN, Rüya, GALL, Tjark, ALLKJA, Ledio, HUSAR, Milan, and HENDAWY, Mennatullah. "What's Next? Some Priorities for Young Planning Scholars to Tackle Tomorrow's Complex Challenges." European Planning Studies (2023): 1-17. https://doi.org/10.1080/09654313.2023.2 218417

WILLIAMS, A.S., J.Y.C. CHEN, G. FRAGOMENI. "Augmented Reality for City Planning." In: CHEN, J.Y.C. and G. FRAGOMENI (eds.). Virtual, Augmented and Mixed Reality, Design and Interaction. HCII 2020. Lecture Notes in Computer Science, vol 12190. Cham: Springer, 2020, pp. [specific pages]. DOI: 10.1007/978-3-030-49695-1 17.

ZIMMERMAN, Patrick Troy. "Liminal Space in Architecture: Threshold and Transition." Master's Thesis, University of Tennessee, 2008. Accessed May 21, 2023. https://trace.tennessee. edu/utk gradthes/453.